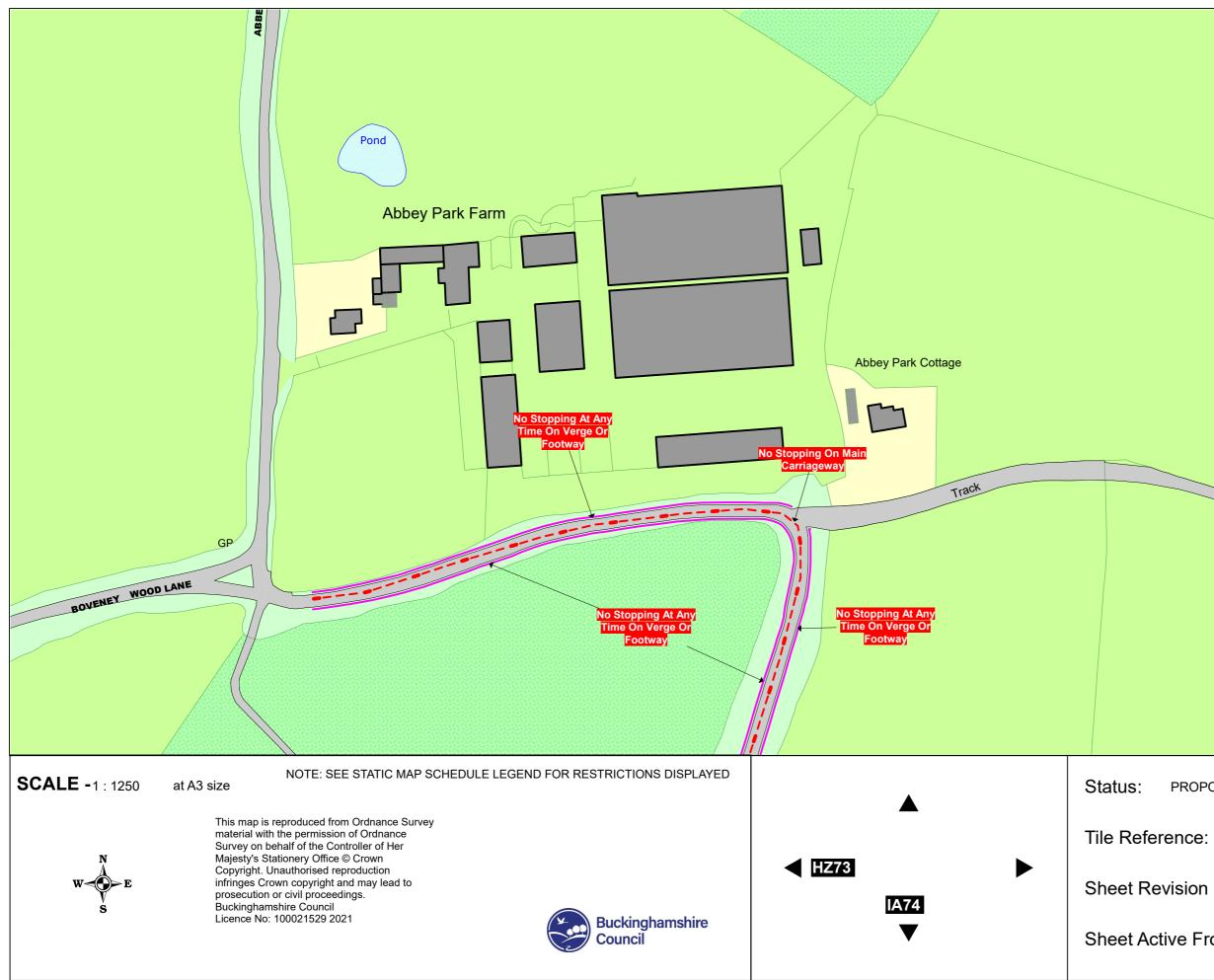


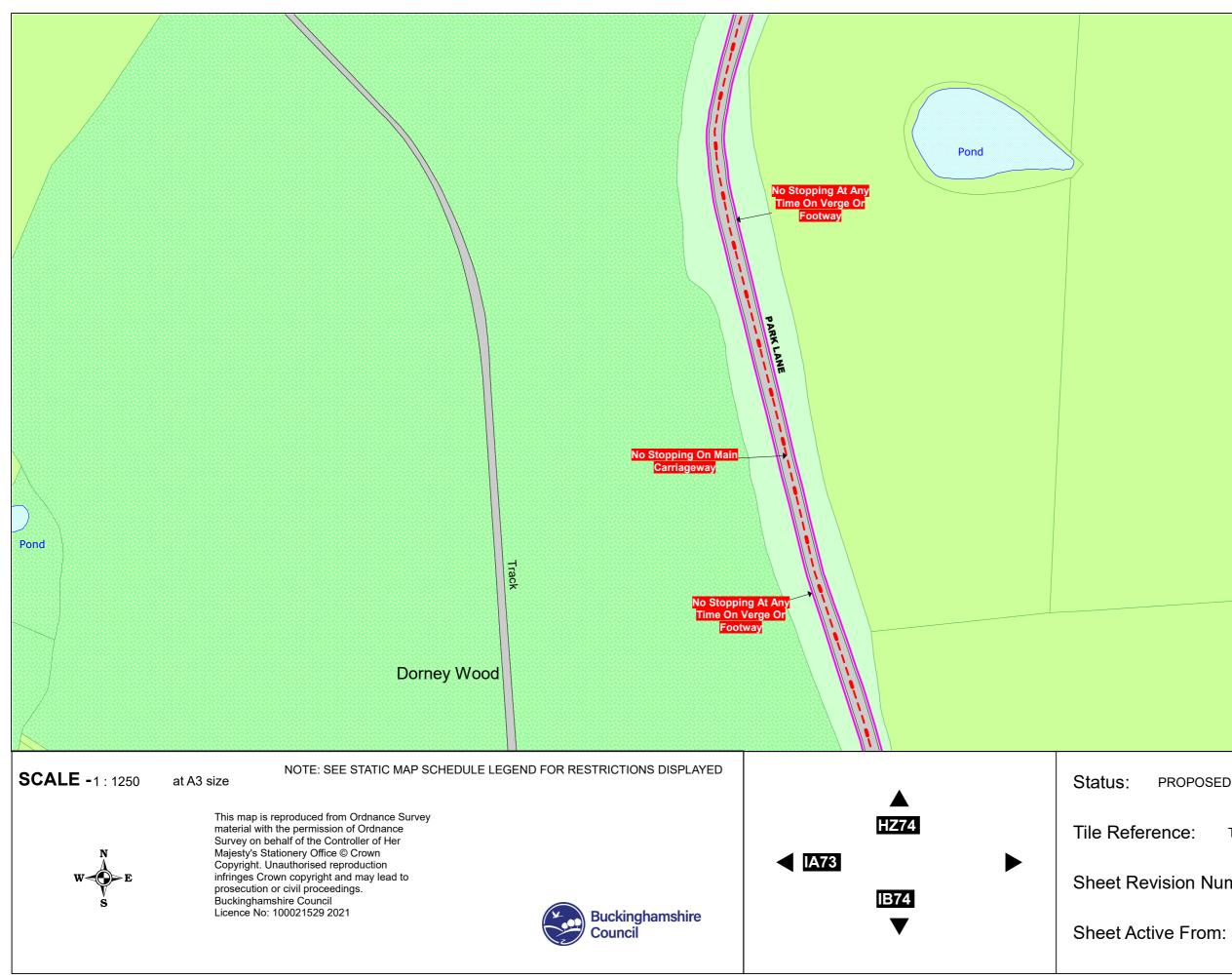
PROPOSED
erence: Tile Ref: FD58
evision Number: 0
ctive From: 17/08/2021

Springfield

The second



PROPOSED Tile Ref: HZ74 Sheet Revision Number: 0 Sheet Active From: 17/08/2021

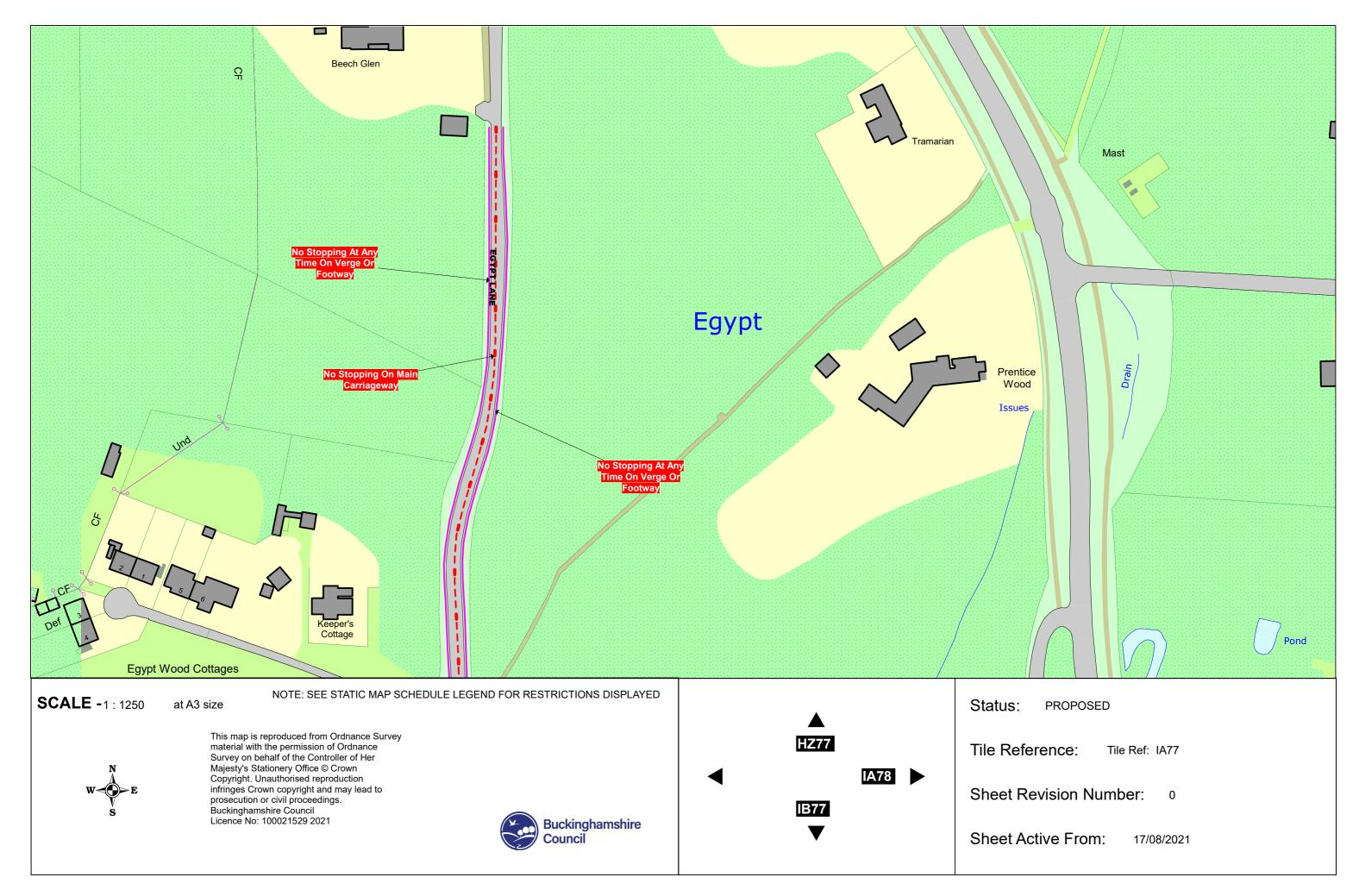


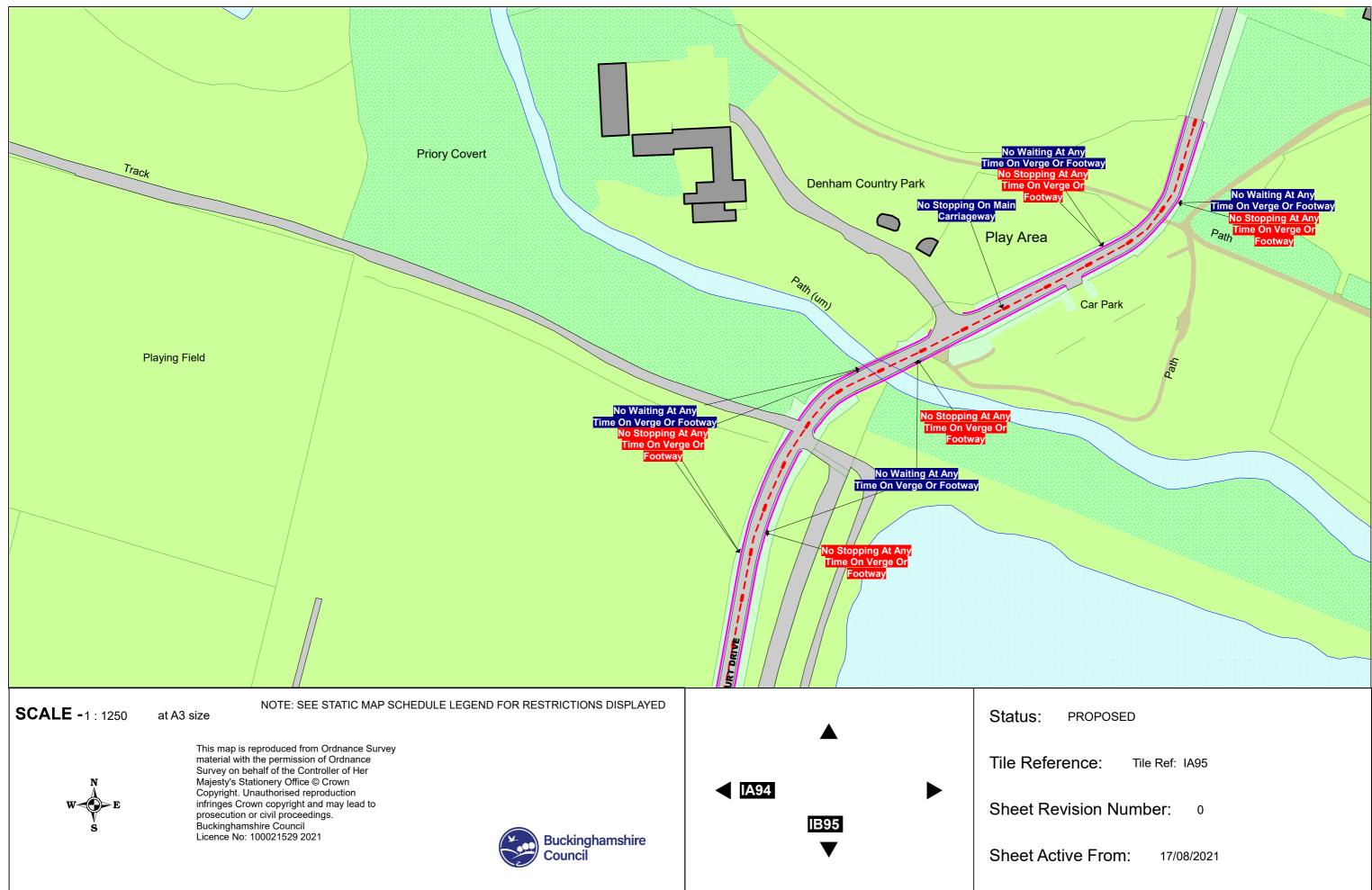
PROPOSED

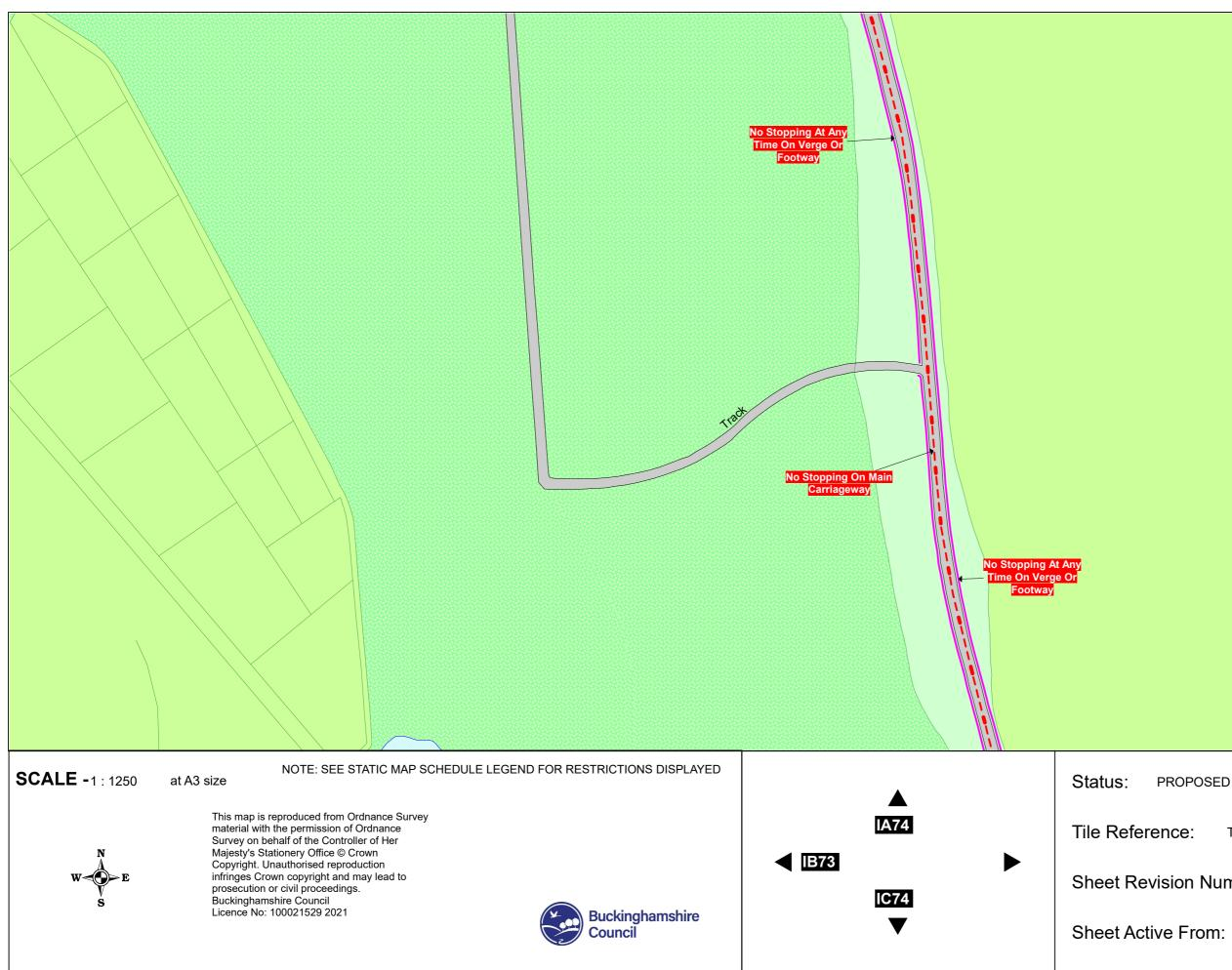
Tile Ref: IA74

Sheet Revision Number: 0

17/08/2021





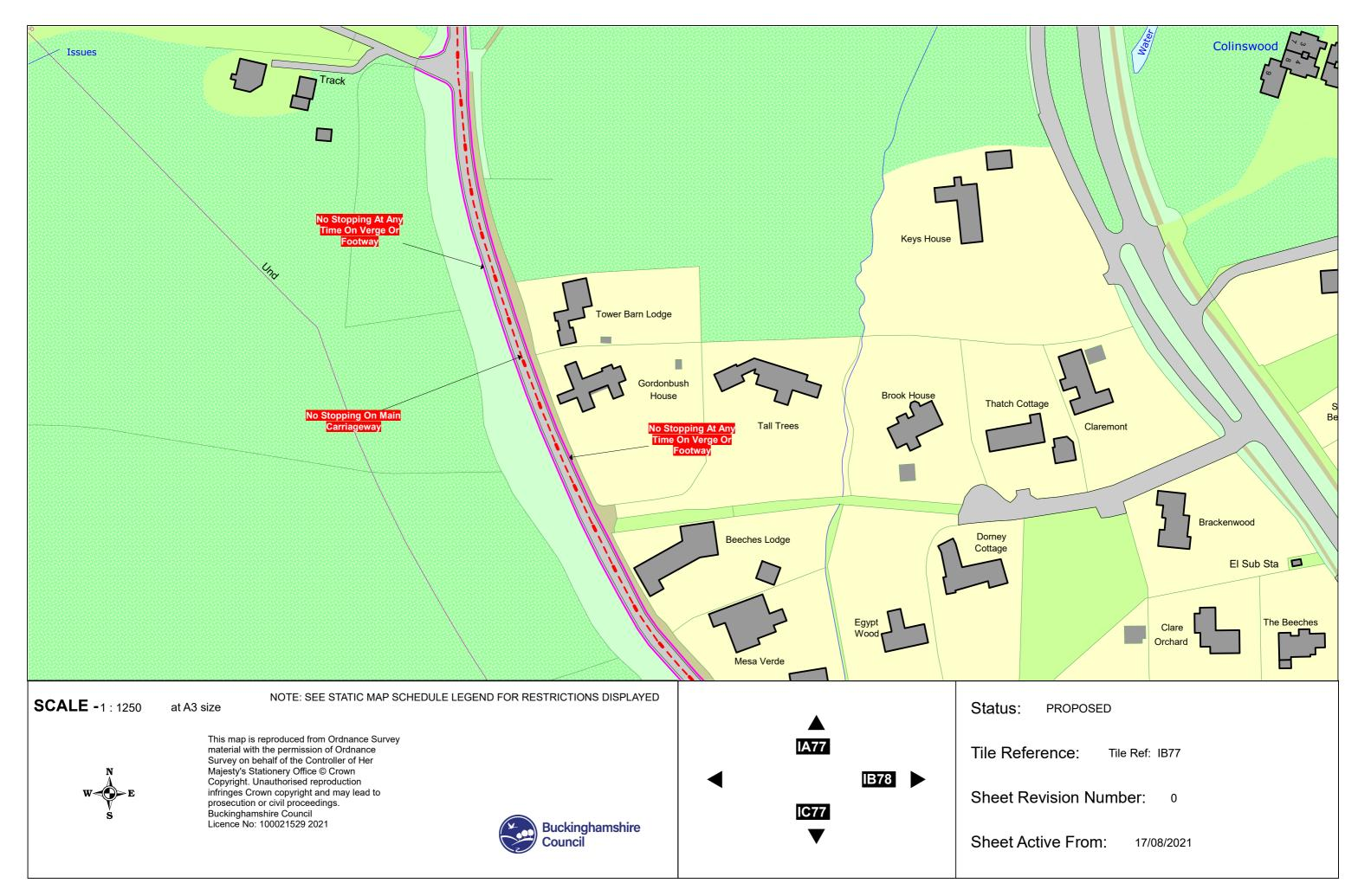


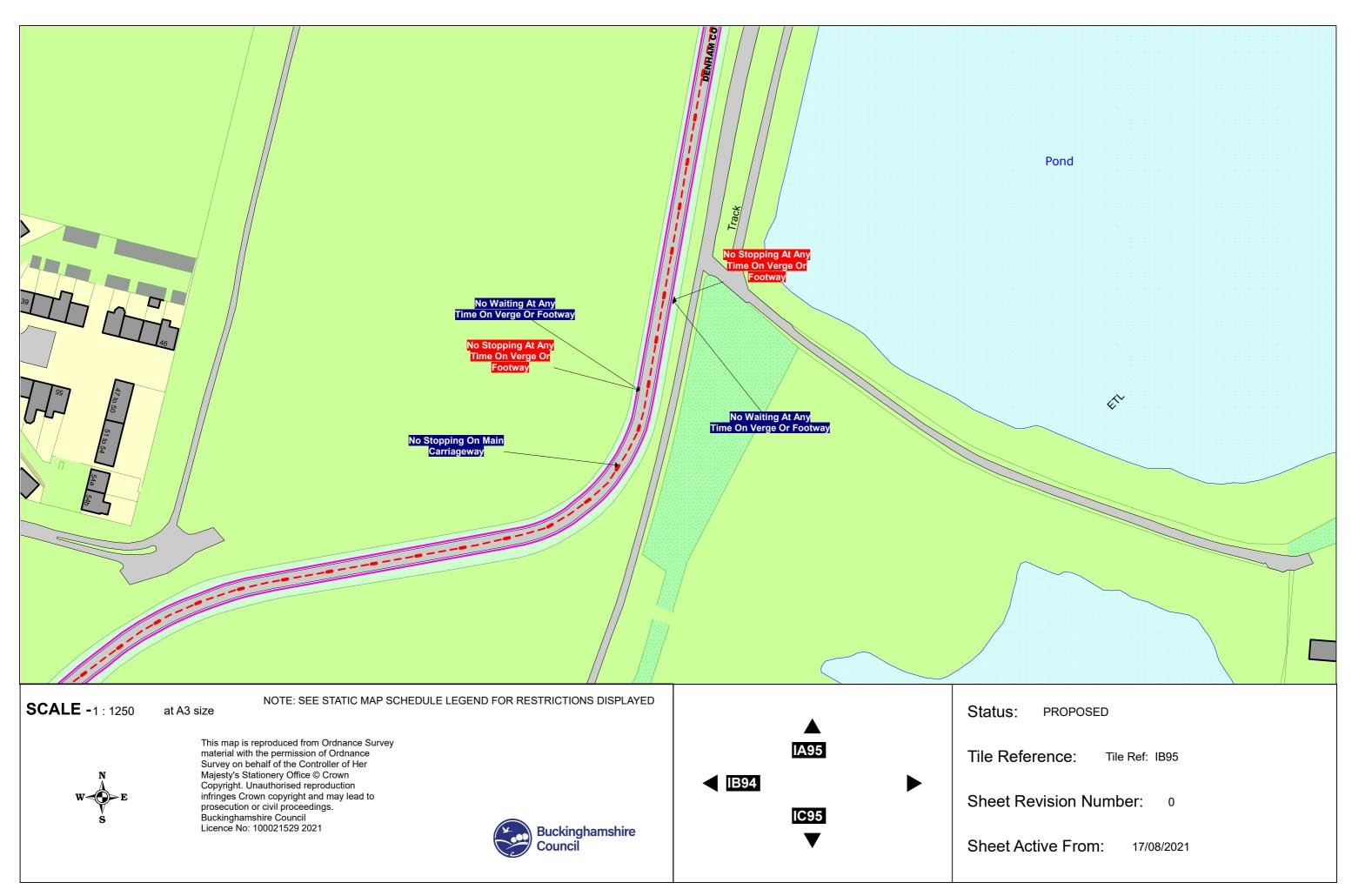
PROPOSED

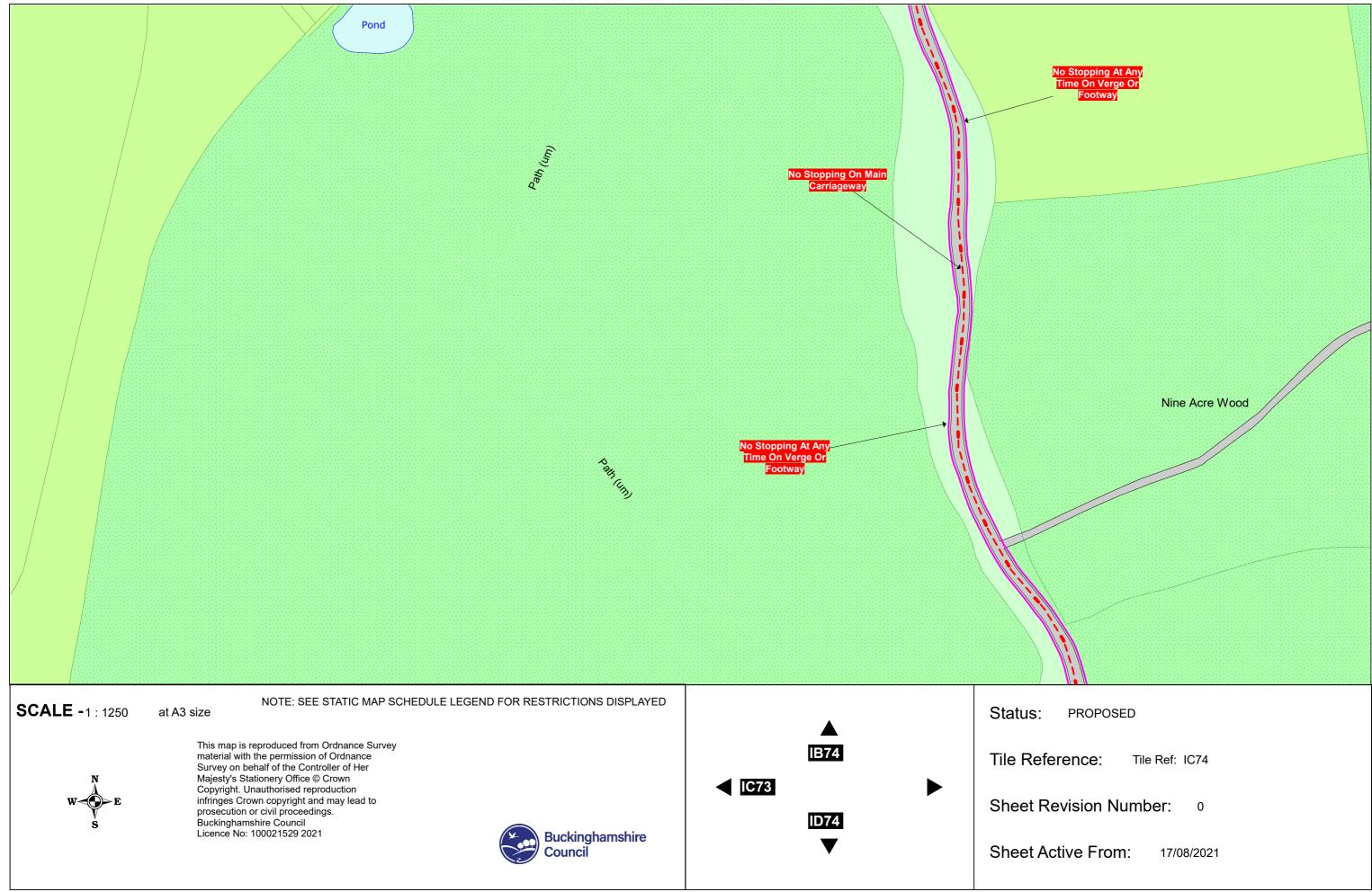
Tile Ref: IB74

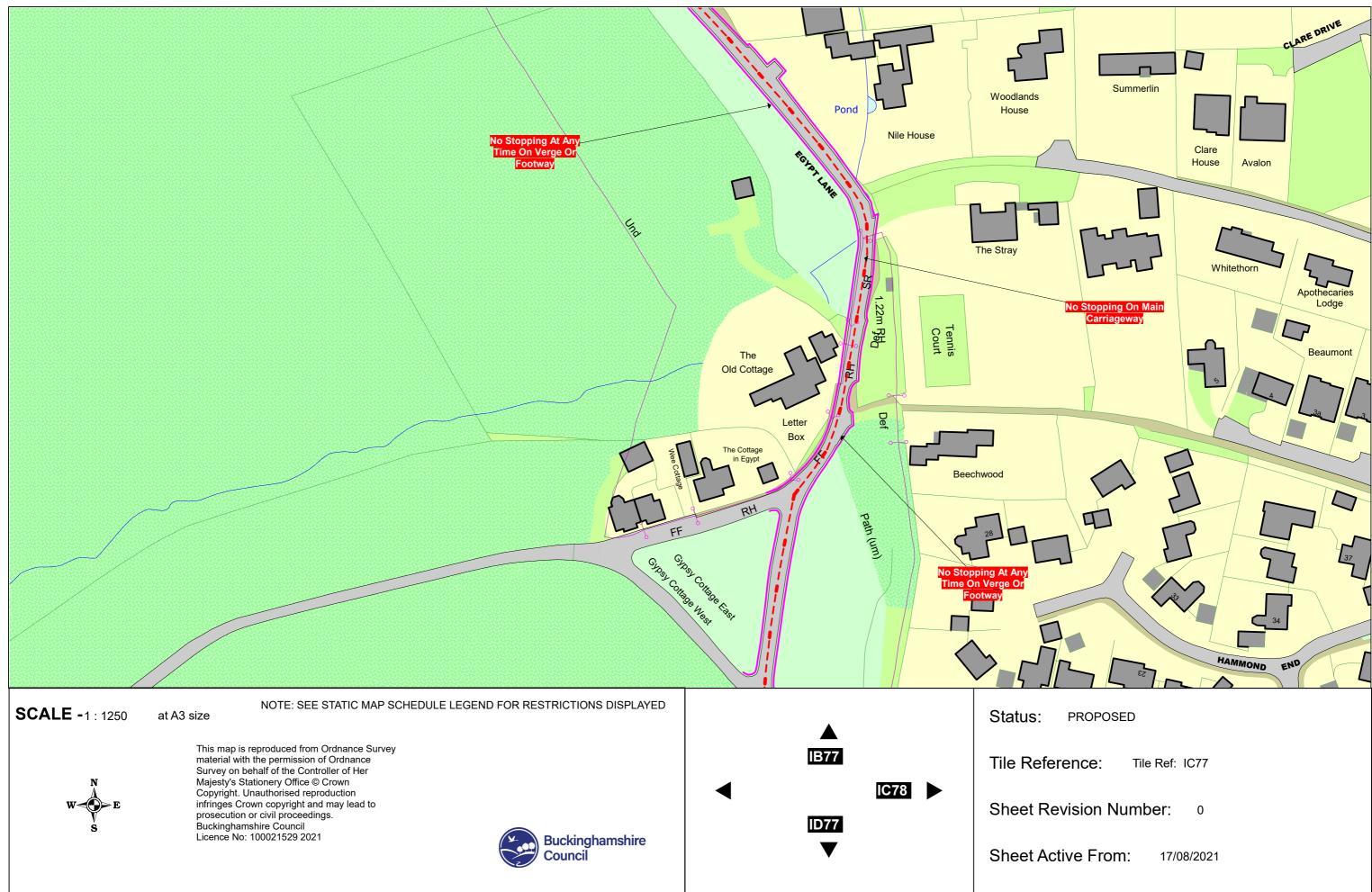
Sheet Revision Number: 0

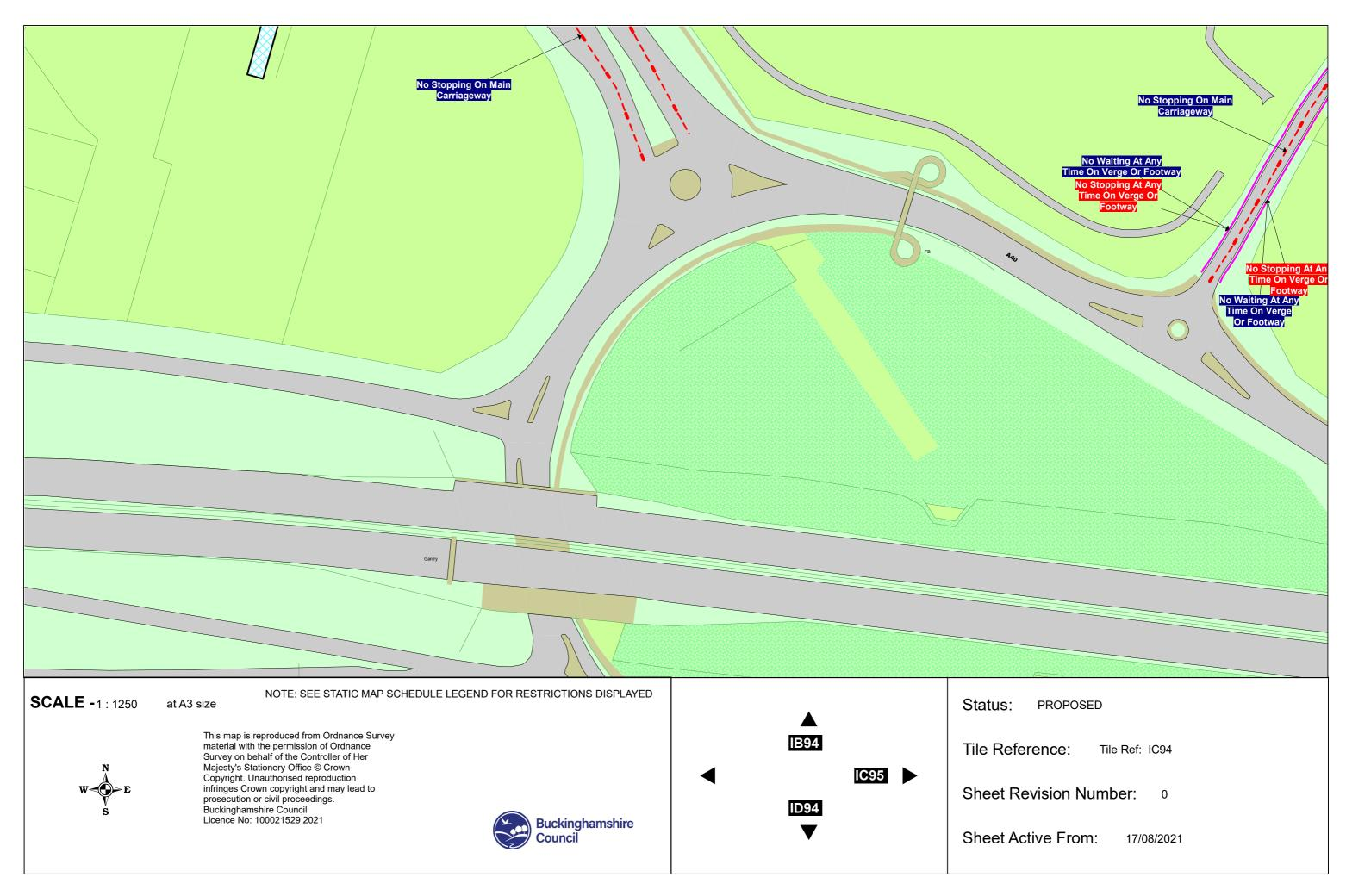
17/08/2021











No Waiting At Ar Time On Verge Or Footwa Stopping At An ne On Verge Or ootway No Stopping On Ц NOTE: SEE STATIC MAP SCHEDULE LEGEND FOR RESTRICTIONS DISPLAYED **SCALE -**1 : 1250 at A3 size Status: PROPOSED This map is reproduced from Ordnance Survey IB95 material with the permission of Ordnance Tile Reference: Tile Ref: IC95 Survey on behalf of the Controller of Her Majesty's Stationery Office © Crown IC94 Copyright. Unauthorised reproduction infringes Crown copyright and may lead to prosecution or civil proceedings. Buckinghamshire Council Licence No: 100021529 2021 Sheet Revision Number: 0 ID95 Buckinghamshire Sheet Active From: Council 17/08/2021



